LOI/SWIF Plan for DWR State Maintained Areas

2015

Mark List



FMO's Goals for LOI/SWIF Implementation

- Improve Levee Maintenance and Reduce Flood Risk
- 2. Access to Section 7 Nexus
- 3. Regain Active Status in PL84-99



Prioritization

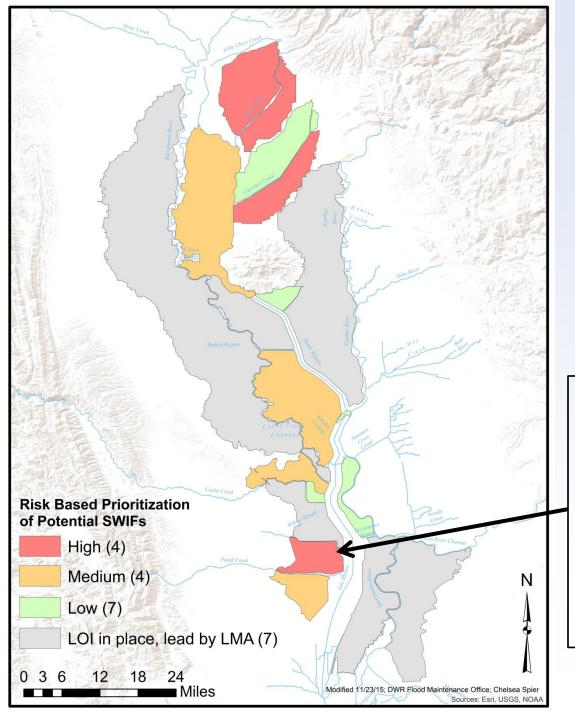
- Selection Criteria
 - Population Protected
 - Infrastructure Protected
 - DWR Sole Maintainer
 - Miles of GGS Habitat



Summary of Potential DWR SWIF Areas

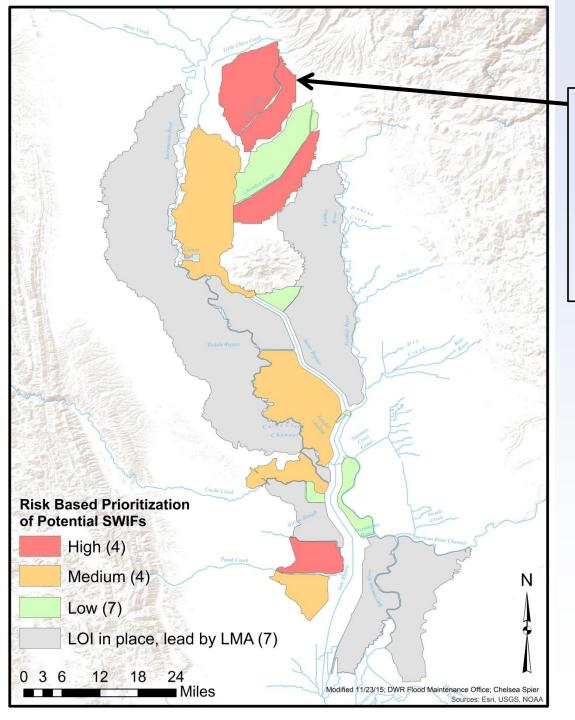
- 22 total
 - 7 LOIs have already been submitted or are being drafted (Lead by other LMAs)
- Of the 15 areas where SWIFs have not been started
 - 5 are maintenance areas (WC 12878)
 - 10 are WC 8361 responsibilities
 - 11 DWR is the sole maintainer





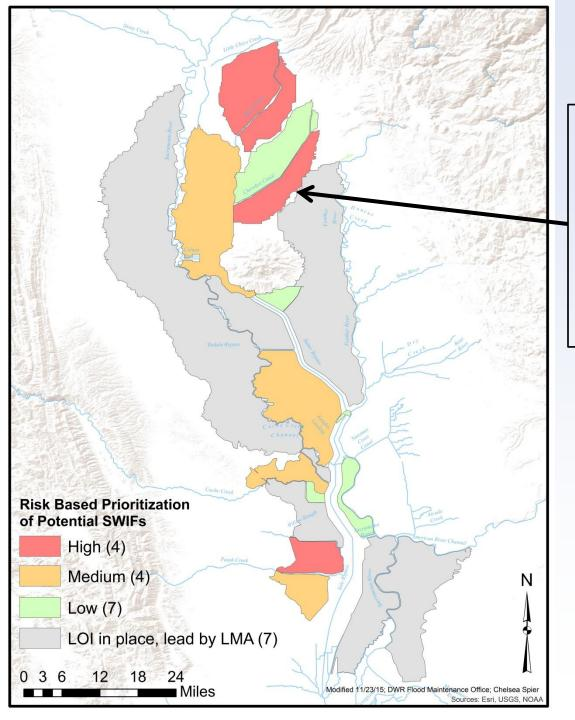
Putah Creek- Yolo Bypass – Willow Slough

- Population Protected: 29,423
- Infrastructure Protected: Not Available
- Miles of Potential GGS Habitat:
 12.3
- DWR sole levee maintainer
- WC: 8361



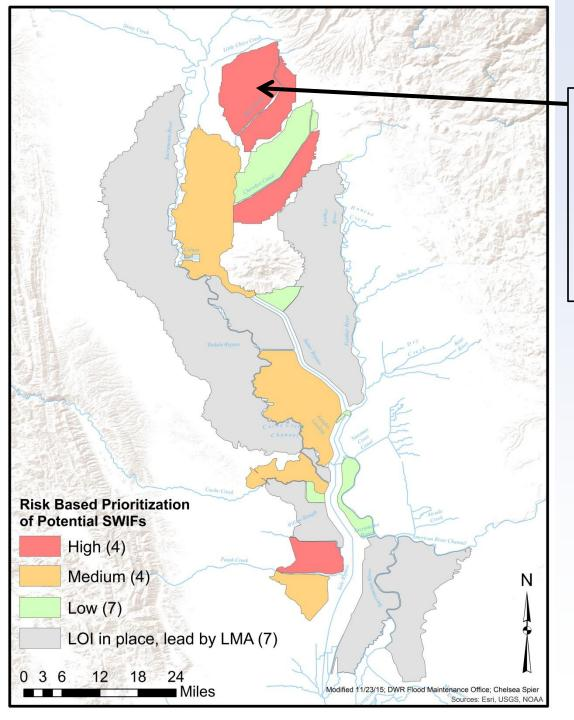
MA5 – Butte Creek L Bank

- Population Protected: 3,819
- Infrastructure Protected: \$627M
- Miles of Potential GGS Habitat:
 10.3
- DWR sole levee maintainer
- WC: 12878



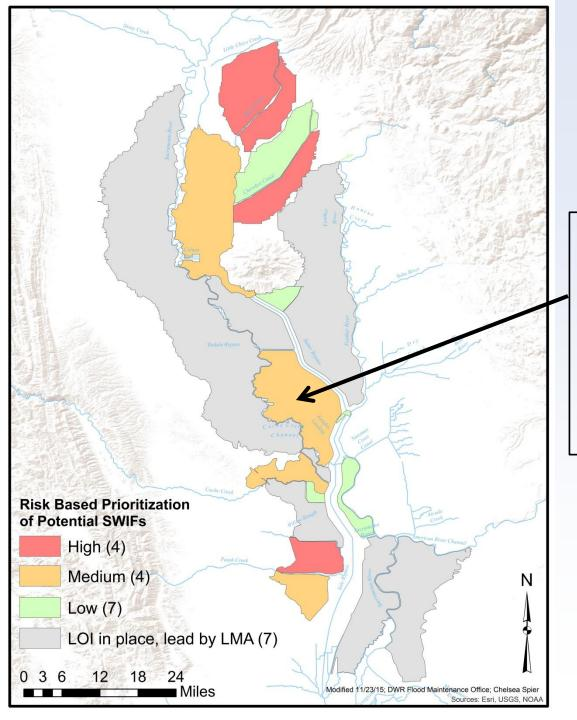
MA13 – Cherokee Canal South L Bank

- Population Protected: 3,279
- Infrastructure Protected: \$172M
- Miles of Potential GGS Habitat:
 16.7
- DWR sole levee maintainer
- WC: 12878



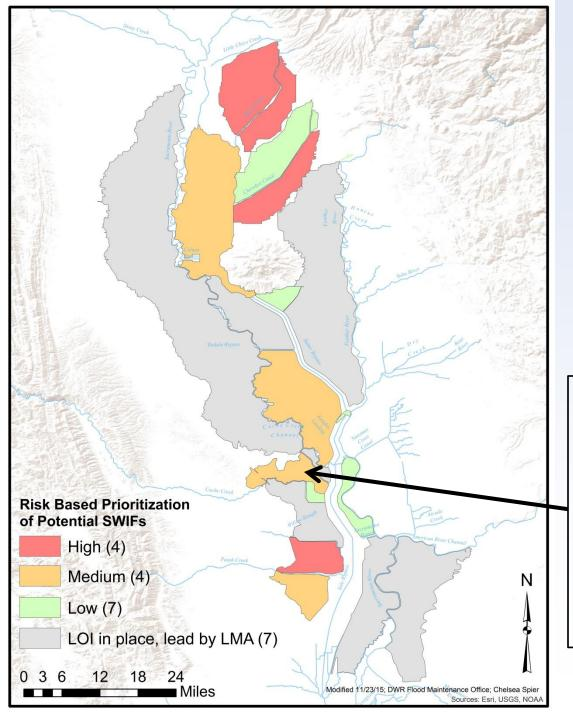
MA5 – Butte Creek R Bank

- Population Protected: 1,395
- Infrastructure Protected: \$141M
- Miles of Potential GGS Habitat:6.7
- DWR sole levee maintainer
- WC: 12878



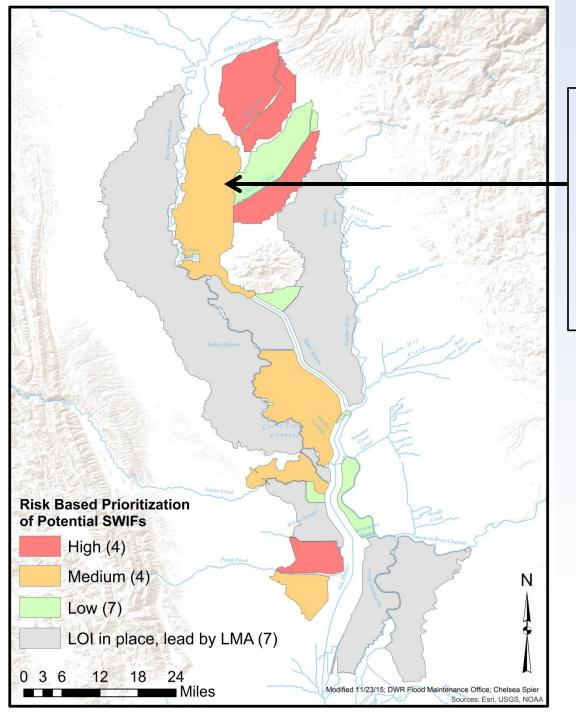
RD1500 and Tisdale Bypass

- Population Protected: 908
- Infrastructure Protected: \$175M
- Miles of Potential GGS Habitat:
 4.4
- DWR shares maintenance responsibilities
- WC: 8361



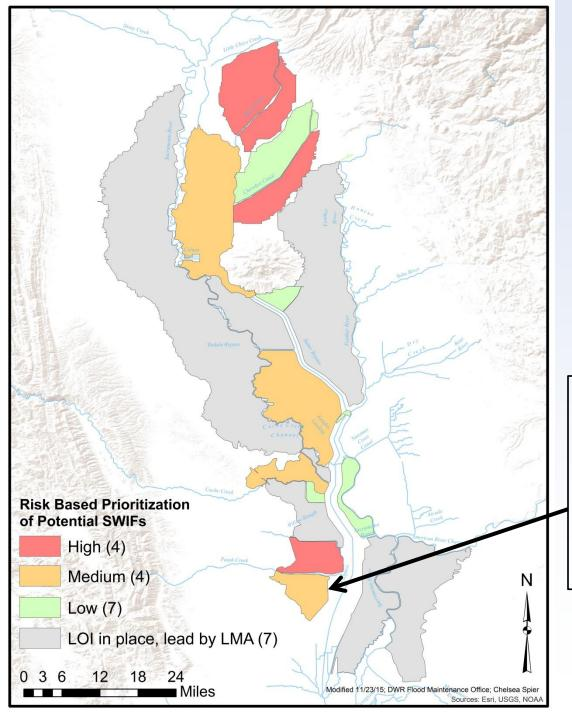
Cache Creek – Yolo Bypass – Knights Landing

- Population Protected: 959
- Infrastructure Protected: \$65M
- Miles of Potential GGS Habitat:
 3.4
- DWR shares maintenance responsibilities
- WC: 8361



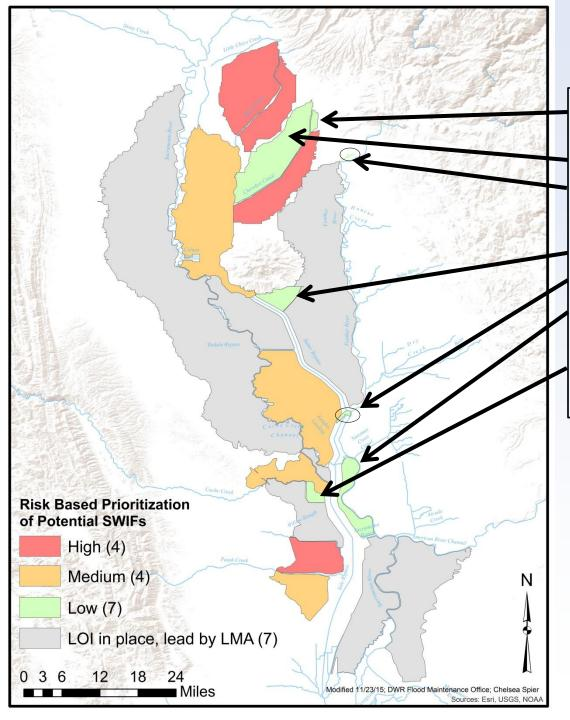
Sacramento River East

- Population Protected: 681
- Infrastructure Protected: \$221
- Miles of Potential GGS Habitat:2.6
- DWR shares maintenance responsibilities
- WC: 8361



Putah Creek R Bank

- Population Protected: 555
- Infrastructure Protected: \$39M
- Miles of Potential GGS Habitat:
 1.0
- DWR sole levee maintainer
- WC: 8361



Low Priority SWIF Areas (Protected Populations are all <500)

- MA13 Cherokee Canal North L Bank
- MA13 Cherokee Canal R Bank
- Feather River Hamilton NE of Afterbay
- Wadsworth Canal Sutter Bypass
- Feather River Nelson Bend
- RD1600, 827, 785, and 537 Sac
 Yolo North
- Yolo Bypass West Levee Cache Creek