



American River Common Features General Re-evaluation Report (GRR) & Joint EIR/EIS

Public Release

Agenda Item 10(A)





GRR Sponsors



Federal Sponsor:

United States Army Corps of Engineers
 Sacramento District (USACE)



Non-federal Sponsor:

Central Valley Flood Protection Board (Board)



Non-federal Partner:

Sacramento Area Flood Control Agency





GRR Goals

The American River Common Features GRR will:

- Evaluate flood risks and risk reduction alternatives for the City of Sacramento and surrounding areas.
- Determine the extent of the federal interest in a plan that will provide flood risk reduction for the study area.
- Non-federal partners goal is also to pursue alternatives consistent with the Central Valley Flood Protection Plan and SB-5.





Recent Board Actions

- 2013 Board approval of GRR Letter of Intent
- 2013 Board approval of Locally Preferred Plan Letter
- 2014 Board approval of the Local and Federal Feasibility Cost Share Agreements

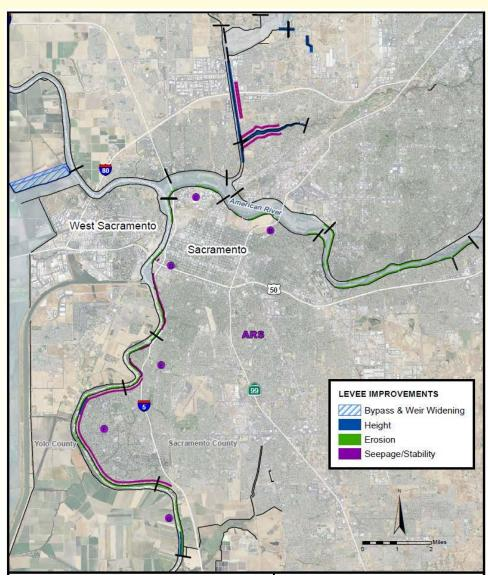
Anticipated Future Board Actions

2015 Board approval of GRR EIR/EIS document



GRR Map







Sacramento River facing downstream toward I street



Sacramento Weir and Bypass





Alternative Comparison

	Alternative 1 (NED)	Alternative 2 (TSP/LPP)
Sacramento River	Seepage and stability improvements, height improvements, erosion improvements	Seepage and stability improvements, height improvements (significantly less than Alternative 1), erosion improvements
American River	Erosion improvements	Erosion improvements
Tributaries (NEMDC, Dry, Robla, Magpie & Arcade Creeks)	Seepage, Stability, & Height improvements	Seepage, Stability, & Height improvements
Sacramento Bypass	N/A	Weir (extend weir 1500') & Bypass Extension (CVFPP system benefit)
		6





Cost Comparison

	Alternative 1 (NED)	Alternative 2 (TSP/LPP)*
Project Cost	\$1,328,273,000	\$1,469,515,000
Benefit Cost Ratio	4.7	4.3
*Cost of Weir and Bypass Improvements = \$238,900,000		

- Tentatively Selected Plan for the GRR is Alternative 2.
- Additional incremental improvements beyond NED will be 100% non-federal cost.
- Non-federal partners currently lobbying for full federal cost share for the TSP.





Tentatively Selected Plan (Alt.2) Sacramento River

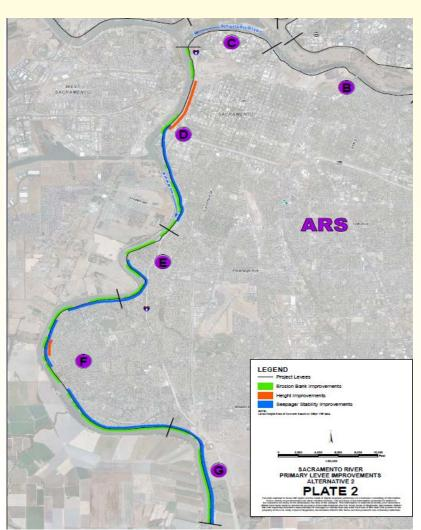
Proposed Improvements:

Seepage & Stability Improvements

Erosion Bank Improvements

Height Improvements

Erosion Rock Trench Improvements

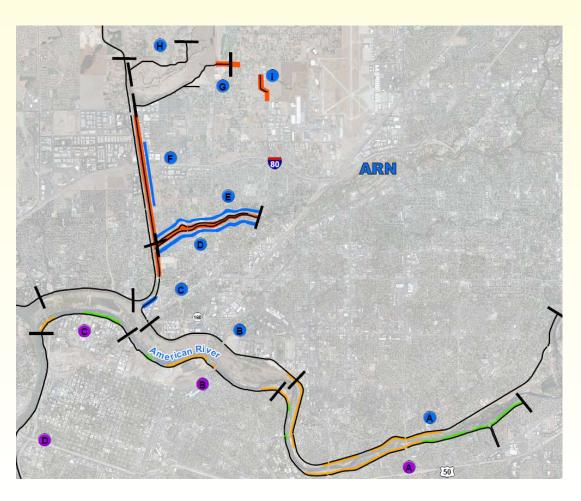




CENTRAL POS CALIFORNIA POSTORIA POSTORI

Tentatively Selected Plan

American River & Tributaries



Proposed Improvements:

Seepage & Stability Improvements

Erosion Bank Improvements

Height Improvements

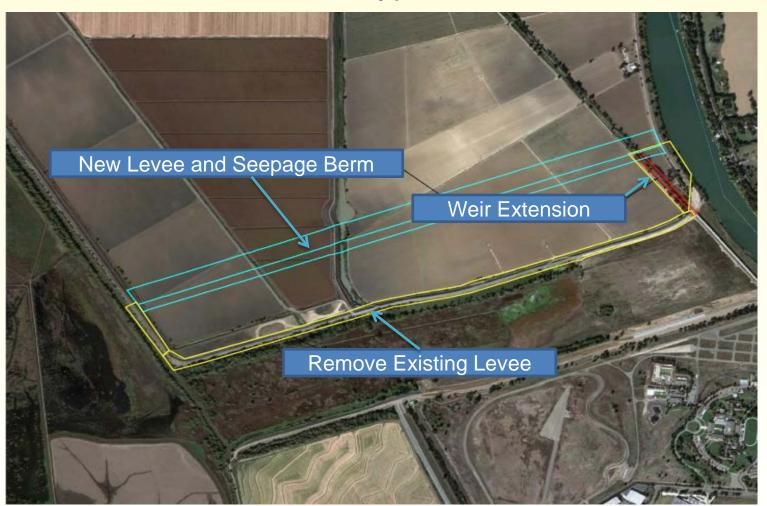
Erosion Rock Trench Improvements





Tentatively Selected Plan

Sacramento Bypass & Weir





Public Consultation and Coordination

Public Meetings:

- ❖ ARCF GRR report and EIS/EIR public release
- ❖ SAFCA FEMA Accreditation Program and EIR public release

Planned locations for Public Meetings:

- North Sacramento Area
- ii. Downtown Sacramento Area
- iii. East Sacramento Area
- iv. Southwestern Sacramento Area





Current GRR Schedule

USACE Milestone

Est. Completion

Milestone #1 (Identify Alternatives)

Completed

Milestone #2 (Tentatively Selected Plan)

- Completed
- Draft release informational briefing to the Board
- Milestone #3 (Agency Decision)

July 2015

- Board action for EIS/EIR Document approval
- Milestone #4 (Civil Works Review Board)

October 2015

Milestone #5 (Chief's Report)

January 2016





Questions?

CVFPB / DWR

Ajala M. Ali, Project Manager 916-574-1454

USACE-SPK

Dan Tibbitts, PM, USACE 916-557-7442

SAFCA

Pete Ghelfi, PE, Director of Engineering 916-874-8733