"Celebrating 103 Years of Flood Management"

CENTRAL VALLEY FLOOD PROTECTION BOARD

California Natural Resources Agency – State of California 3310 El Camino Avenue, Room 151 Sacramento, California 95821 Phone (916) 574-0609 – Fax (916) 574-0682 http://www.cvfpb.ca.gov

BOARD MEMBERS

Bill Edgar, President
Emma Suarez, Vice President
Jane Dolan, Secretary
Mike Villines, Member
Tim Ramirez, Member
Joe Countryman, Member
Clyde Macdonald, Member
Anthony Rendon, Ex Officio Member
Fran Pavley, Ex Officio Member

BOARD STAFF

Leslie Gallagher, Acting Executive Officer
Len Marino, Chief Engineer
Eric Butler, Supervising Engineer
Lucy Montgomery, Chief of Administration
Amber Woertink, Analyst to the Board

BOARD COUNSEL

Leslie Gallagher, Board Chief Counsel Nicole Rinke, Board Counsel

Revised

AGENDA

CENTRAL VALLEY FLOOD PROTECTION BOARD WEST SACRAMENTO AND AMERICAN RIVER COMMON FEATURES TOUR

Friday, July 11, 2014 9:00 AM – 1:00 PM

TOUR SUMMARY:

The Central Valley Flood Protection Board is planning an informational briefing and public tour to visit sites related to the U.S. Army Corps of Engineers' General Re-evaluation Reports for the West Sacramento and American River Common Features projects. The informational briefing and site visits will allow the Board and interested parties to gain a better understanding of the flood management and multi-benefit projects planned for the Sacramento area.

Tour participants will meet at 9:00 AM at the West Sacramento City Hall, in the second floor Council Chambers, for an informational briefing, followed by site visits to both West Sacramento and American River Common Features sites shown on the attached maps. More detailed maps for the tour stops will be provided at City Hall. The Board will visit two locations in the Southport area of West Sacramento and briefly return to City Hall. From there the Board will travel to Howe Avenue near U.S. Highway 50 to view construction of a jet slurry wall (site L10), followed by a visit to the Guy West Bridge erosion site along the American River. Attendees will provide their own transportation, and carpooling is encouraged. Required safety equipment will be provided at site L10. Participants should bring their own water and sun protection, and wear long pants with closed toe shoes.

*action item

Anyone may upon request obtain a copy of background or other material on an agenda item that has been distributed to the Members of the Board. A fee covering the cost of the provision of such materials may be charged. If you need reasonable accommodations due to a disability, or need language assistance, please contact the Equal Opportunity Management Investigations Office at (916) 653-6952, or TDD (916) 653-6934 at least a week prior to the meeting.

Central Valley Flood Protection Board Tour – July 11, 2014 Page 2

Directions to West Sacramento City Hall (tour starting location)

1110 West Capitol Avenue, West Sacramento, California 95691

From Sacramento

Take U.S. 50 west to the Jefferson Boulevard exit. Stay left. At the signal turn right on Jefferson Boulevard. Proceed north to West Capitol Avenue. Turn right on West Capitol. City Hall will be on your left.

From Redding

Take I-5 south to I-80 west. Proceed west on I-80 to the U.S. 50 interchange. Follow the signs for eastbound U.S. 50. Take the Jefferson Boulevard exit. Stay right. At the signal turn left onto Jefferson Boulevard. Proceed north to West Capitol Avenue. Turn right on West Capitol. City Hall will be on your left.

From San Francisco

Take I-80 east to U.S. 50. Take the Jefferson Boulevard exit. At the signal turn left onto Jefferson Boulevard. Proceed north to West Capitol Avenue. Turn right on West Capitol. City Hall will be on your left.

Speakers for the informational briefing and tour include:

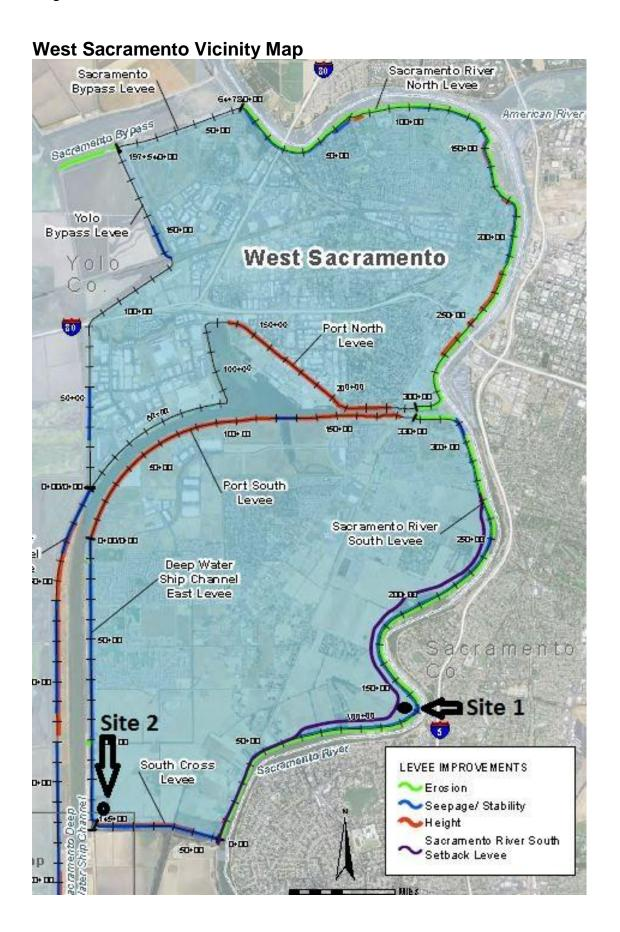
Andrew Muha, U.S. Army Corps of Engineers
Sara Shultz, U.S. Army Corps of Engineers
Eric Nagy, MBK Engineers
Greg Fabun, West Sacramento Flood Control Agency (WSAFCA)
Pete Ghelfi, Sacramento Area Flood Control Agency (SAFCA)

Schedule:

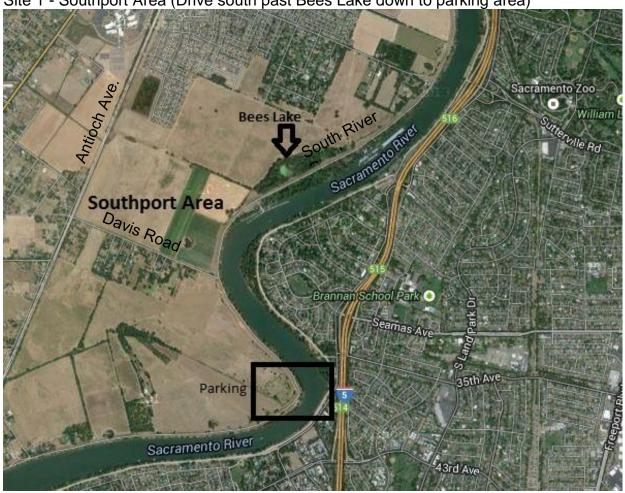
Note: Site Visit times are approximate.

- 9:00 AM Meet in the Council Chambers in West Sacramento for an informational briefing*
- 9:05 AM Opening Remarks & Public Comments (non-agendized items only) Bill Edgar
- 9:15 AM Presentation on GRR's
- 9:45 AM Presentation on Regional Flood Management Planning, Integrated Water Management Planning, and overview of site visits*
- 10:15 AM Southport Levee Improvement Project, South Cross Levee and Deep Water Ship Channel
- 11:15 AM Return to West Sacramento City Hall*
- 11:45 AM American River Common Features Howe Avenue Jet Slurry Wall site (L10 site)
- 12:15 PM American River Common Features Guy West Bridge Erosion Site
- 1:00 PM End of Tour at West Sacramento City Hall Building*

*Note: Restrooms are available at these sites



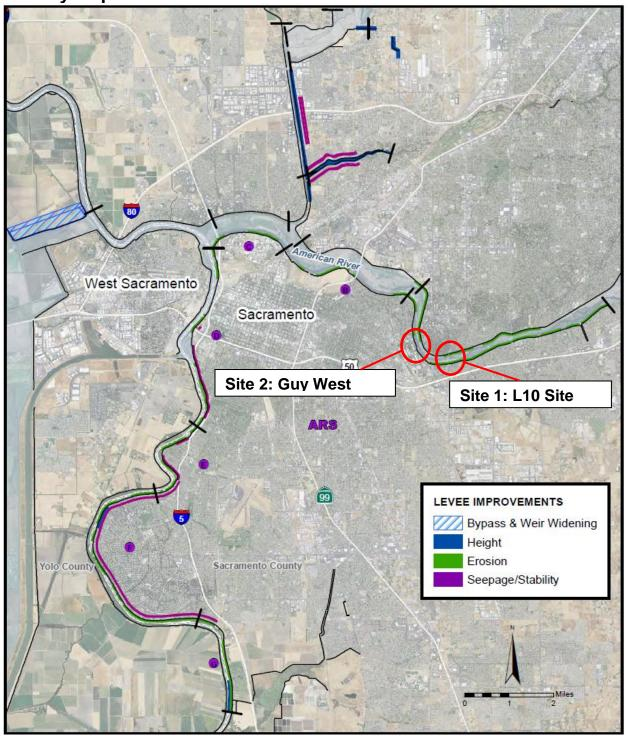
Site 1 - Southport Area (Drive south past Bees Lake down to parking area)



Site 2 - South Cross Levee



Vicinity Map: American River Common Features Sites



Site 1: L10 Construction Site for WRDA 96&99



Site 2: Guy West Bridge Erosion Site

